

SIMULATED LAST GLACIAL MAXIMUM $\Delta^{14}\text{C}_{\text{atm}}$ AND THE DEEP GLACIAL OCEAN CARBON RESERVOIR

V Mariotti^{1,2} • D Paillard¹ • D M Roche^{1,3} • N Bouttes⁴ • L Bopp¹

ABSTRACT. $\Delta^{14}\text{C}_{\text{atm}}$ has been estimated as $420 \pm 80\%$ (IntCal09) during the Last Glacial Maximum (LGM) compared to preindustrial times (0‰), but mechanisms explaining this difference are not yet resolved. $\Delta^{14}\text{C}_{\text{atm}}$ is a function of both cosmogenic production in the high atmosphere and of carbon cycling and partitioning in the Earth system. ^{10}Be -based reconstructions show a contribution of the cosmogenic production term of only $200 \pm 200\%$ in the LGM. The remaining 220‰ have thus to be explained by changes in the carbon cycle. Recently, Bouttes et al. (2010, 2011) proposed to explain most of the difference in $\text{pCO}_{2\text{atm}}$ and $\delta^{13}\text{C}$ between glacial and interglacial times as a result of brine-induced ocean stratification in the Southern Ocean. This mechanism involves the formation of very saline water masses that contribute to high carbon storage in the deep ocean. During glacial times, the sinking of brines is enhanced and more carbon is stored in the deep ocean, lowering $\text{pCO}_{2\text{atm}}$. Moreover, the sinking of brines induces increased stratification in the Southern Ocean, which keeps the deep ocean well isolated from the surface. Such an isolated ocean reservoir would be characterized by a low $\Delta^{14}\text{C}$ signature. Evidence of such ^{14}C -depleted deep waters during the LGM has recently been found in the Southern Ocean (Skinner et al. 2010). The degassing of this carbon with low $\Delta^{14}\text{C}$ would then reduce $\Delta^{14}\text{C}_{\text{atm}}$ throughout the deglaciation. We have further developed the CLIMBER-2 model to include a cosmogenic production of ^{14}C as well as an interactive atmospheric ^{14}C reservoir. We investigate the role of both the sinking of brine and cosmogenic production, alongside iron fertilization mechanisms, to explain changes in $\Delta^{14}\text{C}_{\text{atm}}$ during the last deglaciation. In our simulations, not only is the sinking of brine mechanism consistent with past $\Delta^{14}\text{C}$ data, but it also explains most of the differences in $\text{pCO}_{2\text{atm}}$ and $\Delta^{14}\text{C}_{\text{atm}}$ between the LGM and preindustrial times. Finally, this study represents the first time to our knowledge that a model experiment explains glacial-interglacial differences in $\text{pCO}_{2\text{atm}}$, $\delta^{13}\text{C}$, and $\Delta^{14}\text{C}$ together with a coherent LGM climate.

INTRODUCTION

Records of the last deglaciation present a very well documented time series of $\Delta^{14}\text{C}_{\text{atm}}$, from around $420 \pm 80\%$ at the Last Glacial Maximum (LGM, defined here as 18–24 ka BP, following Mix et al. 2001) to 0‰ during the preindustrial period (Reimer et al. 2009). Variations in $\Delta^{14}\text{C}_{\text{atm}}$ depend both on the cosmogenic production rate of ^{14}C in the upper atmosphere and on the exchange of ^{14}C between the atmosphere, the terrestrial biosphere, and the ocean. Both model and data studies have investigated the causes of these changes in $\Delta^{14}\text{C}$ during the last deglaciation. Broecker and Barker (2007) do not exclude the possibility that ^{14}C production rate reconstructions could be underestimated during the glacial period, and thus that ^{14}C production only could explain LGM $\Delta^{14}\text{C}$. In their studies based on geomagnetic field and ^{10}Be estimates, Muscheler et al. (2004, 2005) suggest that the production rate cannot explain the entire magnitude of the $\Delta^{14}\text{C}_{\text{atm}}$ change during last deglaciation, but that changes in the global carbon cycle are also needed. Different mechanisms have been proposed to study the role of the carbon cycle in the decreased $\Delta^{14}\text{C}_{\text{atm}}$ during this period: a sudden interruption of deep water formation (Meissner et al. 2003); a resumption of ocean circulation (Köhler et al. 2005, 2006); a reduction in the biological pump caused by reduced iron fertilization (Köhler et al. 2005, 2006); an increase in Southern Ocean vertical mixing rates (Köhler et al. 2005; Tschumi et al. 2011); or a breakdown in Southern Ocean stratification (Köhler et al. 2005). The latter 2 mechanisms imply changes in the Southern Ocean ventilation but do not give any precise physical mechanism to explain such changes.

¹Laboratoire des Sciences du Climat et de l'Environnement (LSCE/IPSL), CEA/CNRS-INSU/UVSQ, Gif-sur-Yvette Cedex, France.

²Corresponding author. Email: veronique.mariotti@lsce.ipsl.fr.

³Cluster Earth and Climate, Faculty of Earth and Life Sciences, Vrije Universiteit, Amsterdam, the Netherlands.

⁴NCAS-Climate, Department of Meteorology, University of Reading, Reading RG6 6BB, United Kingdom.

Bouttes et al. (2010, 2011) recently suggested to explain the differences in both $p\text{CO}_{2\text{atm}}$ and $\delta^{13}\text{C}$ between glacial and interglacial times as resulting from brine-induced ocean stratification in the Southern Ocean. Indeed, sea-ice formation around Antarctica releases salt, which induces the formation of very saline waters underneath. During interglacial times, most of this water mass would be mixed with freshwater from ice shelf melting; only a fraction would sink down the continental slope. During glacial times, the expansion of the Antarctic ice sheet, alongside lowering of the sea level, changes this configuration: most of the saline water mass would flow along the continental slope to reach the deep ocean (Bouttes et al. 2010). In addition to these changes, sea-ice formation is also enhanced during glacial times due to (1) enhanced katabatic winds along the ice sheet and (2) cooling of sea surface temperatures (SST). This enhanced sinking of brines may be responsible for transferring carbon in the deep ocean. Moreover, during the LGM, we know from salinity reconstructions thanks to pore fluid measurements (Adkins et al. 2002) and from $\delta^{13}\text{C}$ data (Curry and Oppo 2005) that the deep and bottom water masses were saltier and that the ocean was more stratified than today. The sinking of brine mechanism, with enhanced top-to-bottom transport of dense waters, can partly explain both the high salinity and increased stratification. The deep glacial ocean reservoir would then be carbon-enriched but also ^{14}C -depleted because this water mass would be well isolated from the upper ocean caused by intensified stratification.

Numerous studies measure evidence of such an isolated deep reservoir in the ocean (Sikes et al. 2000; Skinner et al. 2010; Thornalley et al. 2011; Burke and Robinson 2012). Other studies, however, question the existence of such a ^{14}C -depleted deep ocean carbon reservoir mainly because of the lack of low ^{14}C concentrations in their measurements (Broecker and Clark 2010; De Pol-Holz et al. 2010; Cl��roux et al. 2011) or because of the potential dissipation of such a signal induced in the ocean (Hain et al. 2011). Some others at least question its Southern Ocean origin: the deep reservoir alimentation could come from the North Pacific water masses (Rose et al. 2010) or from the North Atlantic-ventilated water masses (Kwon et al. 2012).

We show here that (1) a deep ^{14}C -depleted and CO_2 -enriched ocean reservoir mainly due to brine-induced ocean stratification in the Southern Ocean is plausible to explain LGM values of $\Delta^{14}\text{C}$, $\delta^{13}\text{C}$, and $p\text{CO}_{2\text{atm}}$ and that (2) this is the main mechanism responsible for changes in ^{12}C , ^{13}C , and ^{14}C over the last deglaciation in our modeling experiment.

MODEL AND EXPERIMENTAL DESIGN

Model Developments

CLIMBER-2 (Petoukhov et al. 2000) is a climate model of intermediate complexity that includes full carbon cycling (both in land and ocean), and computes explicitly carbon isotopes ^{13}C and ^{14}C (Brovkin et al. 2002, 2007). It has already been successfully tested under glacial conditions (Ganopolski and Rahmstorf 2001). For the specific needs of our study, we have further developed this model. Previously, $\Delta^{14}\text{C}_{\text{atm}}$ was set to a constant level. It is now interactively computed by the model with explicit fluxes from the ocean and the terrestrial biosphere. Following Tschumi et al. (2011), we do not apply any isotopic fractionation on ^{14}C (neither biological nor air-sea exchanges), and thus can compare directly to the $\Delta^{14}\text{C}$ from the data.

Forcings and Varying Parameters

In order to obtain $\Delta^{14}\text{C}_{\text{atm}} = 0\text{‰}$ in preindustrial times (PI), we have adjusted the cosmogenic production rate from Masarik and Beer (1999) ($2.02 \text{ atom cm}^{-2} \text{ s}^{-1} (\pm 10\%)$) to the carbon budget of CLIMBER-2. All our glacial simulations are under LGM boundary conditions, with glacial solar

insolation from Berger (1978) and ice sheets from Peltier (2004). The salinity and nutrient mean concentrations are increased by 3.3% to account for the ~120-m sea-level fall. pCO_{2atm} is explicitly simulated in our model, thus responding to changes in land and ocean reservoirs to climate change. However, the radiative effect of pCO_{2atm} is computed with a constant pCO_{2atm} value of 190 ppm (Monnin et al. 2001), and not varying in time for our LGM simulations. In the following, we only show the varying pCO_{2atm} .

Following the study of Bouttes et al. (2011), which successfully reconciled LGM pCO_2 and $\delta^{13}C$, we have studied different model settings by changing the values of key parameters for the mechanisms considered here. In addition to varying the sinking of brines, we also consider the following potential mechanisms: iron fertilization that can increase the uptake of carbon by biology; and the sensitivity of vertical diffusion to brine-induced stratification that isolates deep waters from surface waters. The values of these parameters are listed in Table 1.

Table 1 Parameter values in the different simulations: *frac* is the fraction of salt released by sea-ice formation that sinks to the bottom of the ocean; *alpha* measures the sensitivity of vertical diffusion to stratification

through the formula $K_z = K_0 \left(\frac{N}{N_0} \right)^{-\alpha}$ where $N = \left(\frac{g}{\rho_0} \frac{\partial \rho}{\partial z} \right)^{1/2}$; *iron* measures the proportion of nutrients consumed for photosynthesis and can vary between 0 (no nutrient consumed) and 1 (all nutrients consumed, equivalent to a maximum iron fertilization); *prodC14* is normalized by the preindustrial production rate, which means that preindustrial *prodC14* would be equal to 1. The range of the parameter values is chosen after the study of Bouttes et al. (2011).

Parameters	<i>frac</i>	<i>alpha</i>	<i>iron</i>	<i>prodC14</i>
PI simulation	0	0	0	1
LGM runs - 1st set	0.6; 0.7; 0.8	0.5; 0.6; 0.7; 0.8	0.0; 0.1; 0.2; 0.3	1
LGM runs - 2nd set	0.6; 0.7; 0.8	0.5; 0.6; 0.7; 0.8	0.0; 0.1	1.15; 1.20; 1.25; 1.30
LGM best guess	0.8	0.5	0.1	1.25

Towards a Best-Guess Simulation

We performed 2 sets of experiments (see Table 1). For the first set, we kept the ^{14}C production rate at its preindustrial value, and looked for simulations where pCO_{2atm} , $\delta^{13}C_{atm}$ and Atlantic $\Delta\delta^{13}C_{ocn}$ were in the LGM data range (185 to 195 ppm for pCO_2 , -6.55 to -6.35‰ for $\delta^{13}C_{atm}$, and 1.3 – 1.5‰ for Atlantic $\Delta\delta^{13}C_{ocn}$ ($\delta^{13}C$ gradient in the Atlantic between the surface [0–2000 m] and the bottom [3000–5000 m])). In the second set of experiments, we kept the parameters corresponding to the 7 simulations that were in the LGM pCO_{2atm} and $\delta^{13}C$ data range, and we changed the ^{14}C production rate within the range of LGM production data (1.15 to 1.4, Laj et al. 2002). The objective was to simulate the LGM $\Delta^{14}C_{atm}$ in the range of the data (between 330 and 500‰). At that point, we selected a “best guess” simulation, which is the simulation that minimizes the distance between LGM data and simulated $\Delta^{14}C_{ocn}$. The pCO_{2atm} , $\delta^{13}C$, and $\Delta^{14}C$ values of the best guess are therefore all in the range of data. Note that the ^{14}C production rate is set to a constant value in our simulations. We have indeed assumed that the time variation of the production prior to the LGM was negligible in explaining LGM $\Delta^{14}C_{atm}$, which seems reasonable, because according to Laj et al. (2002), the ^{14}C production rate varied only between 1.05 and 1.40 in the 10 kyr preceding the LGM (compared to the 0.75–2.20 range during the last 75 kyr). The effect of time variations of ^{14}C production will be tested in future studies.

In the following, we discuss this best-guess simulation, along with its decomposition in the different mechanisms involved, to evaluate the relative part of each of these mechanisms in explaining changes in $\Delta^{14}C_{atm}$ and pCO_{2atm} .

RESULTS AND DISCUSSION

Before conducting the LGM simulations, we address the performance of the simulated ^{14}C data in the new version of CLIMBER-2 compared to the prebomb GLODAP (Key et al. 2004) data (Figure 1). We performed a simulation under preindustrial and prebomb conditions, with atmospheric $\Delta^{14}\text{C}$ set at 0‰. For the Atlantic section, our simulation results are very close to both the mean value and the distribution of $\Delta^{14}\text{C}$ concentrations, even if the model tends to be slightly more stratified as shown by the too-negative values of $\Delta^{14}\text{C}$ (−150‰ vs. −110‰ in GLODAP) in the deep South Atlantic. For the Pacific section, the Southern Ocean part is well represented, but the deep North Pacific Ocean has too-low $\Delta^{14}\text{C}$ concentrations (−300‰ vs. −220‰ in GLODAP), which are due to the misrepresentation of deep Pacific water masses characteristics, an outcome of the longitudinally averaged basins configuration of the CLIMBER-2 ocean model. Nonetheless, even in more complex 3D ocean general circulation models, very negative values of $\Delta^{14}\text{C}$ are often simulated in the deep North Pacific ocean (Orr 2004; Franke et al. 2008; Tschumi et al. 2011). Overall, the simulated $\Delta^{14}\text{C}$ values agree with the data in most of the ocean, especially in the Atlantic Ocean and the Southern Ocean, which are crucial basins for the sinking of brine mechanism we are testing here.

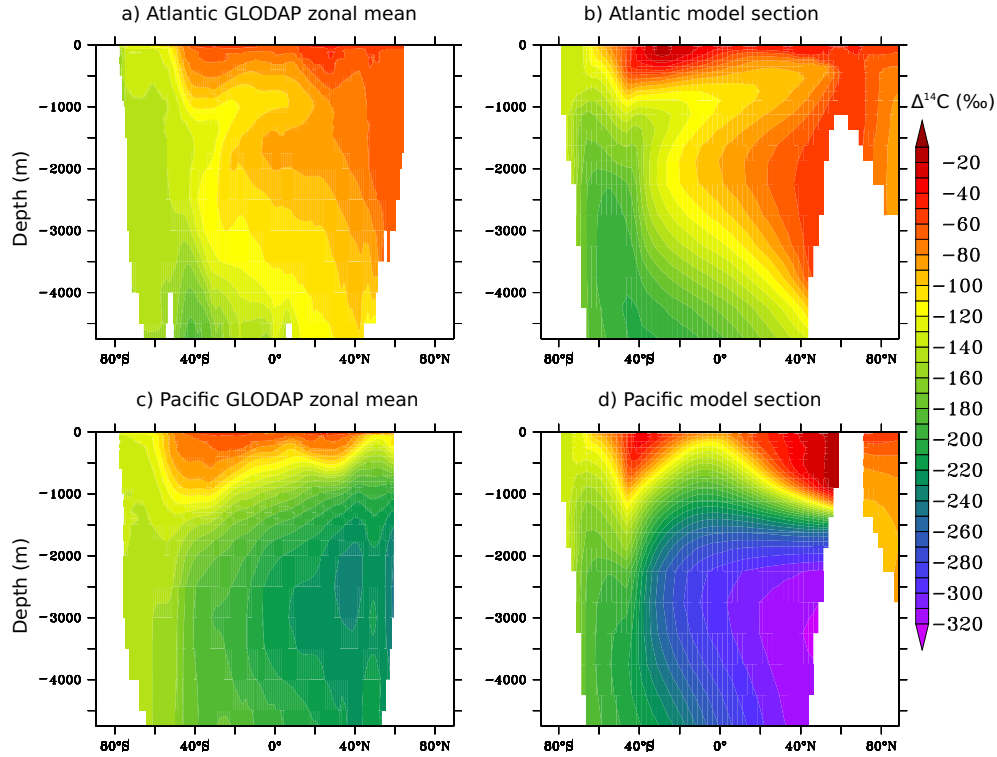


Figure 1 Comparison of GLODAP prebomb $\Delta^{14}\text{C}$ concentrations (Key et al. 2004) averaged for each basin (a) Atlantic and c) Pacific), and CLIMBER-2 preindustrial simulation sections (b) Atlantic and d) Pacific).

The best guess for LGM simulations is obtained for high values of *frac* and *alpha* (0.8 and 0.5 respectively, see Table 1) and for a rather small value of *iron* (0.1). Thus, the brine mechanism (sinking of brines and brine-induced stratification effect on vertical mixing) seems to be more important than the biological pump in explaining changes in the carbon cycle for the last deglaciation. The

Simulated LGM $\Delta^{14}C_{atm}$ and Deep Glacial Ocean C

change in production rate is also significant ($prodC14 = 1.25$, i.e. 25% more than under preindustrial conditions), but this is still within the average of LGM estimates (Laj et al. 2002). It is thus not necessary to increase the cosmogenic production beyond 1.4 to have ^{14}C results in agreement with LGM data. The values obtained for the different carbon constraints are within the LGM data error bars: $\Delta^{14}C_{atm} = 447\text{‰}$; $pCO_{2atm} = 191.5$ ppm; $\delta^{13}C_{atm} = -6.36\text{‰}$; and $\Delta\delta^{13}C_{ocn} = 1.3\text{‰}$.

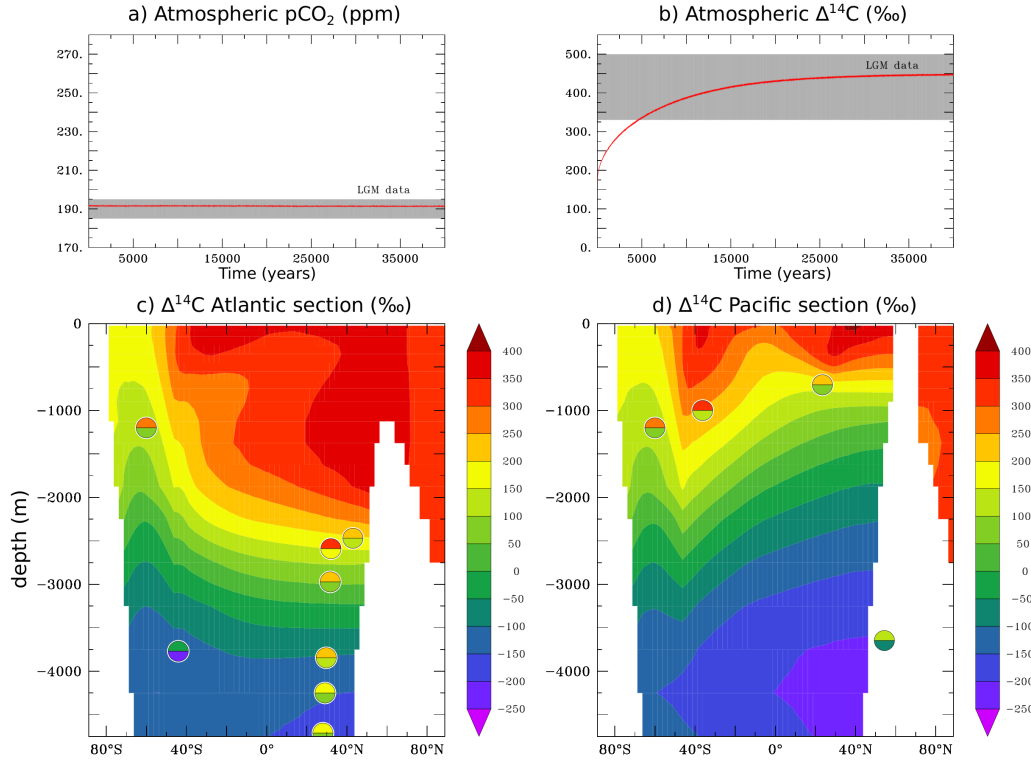


Figure 2 Best-guess results (defined in Figure 3): a) Atmospheric pCO_2 as a function of model time (yr); b) Atmospheric $\Delta^{14}C$ (‰); Sections of $\Delta^{14}C$ (‰) in c) the Atlantic Ocean and d) the Pacific Ocean. In the last 2 plots, the fields represent the simulated year 40,000 and data points incorporate the error bar inherent to the data: the upper (respectively lower) part of the circle represents the maximum (respectively minimum) value of $\Delta^{14}C$ in the core at the dated LGM section. Data references are Burke and Robinson (2012); De Pol-Holz et al. (2010); Galbraith et al. (2007); Keigwin (2004); Marchitto et al. (2007); Robinson et al. (2005); and Skinner et al. (2010).

If we consider the $\Delta^{14}C_{ocn}$ results of the best guess, we can see in Figure 2 that the model fits all the reconstructions that are located within the model ocean boundaries, except for 3. Those reconstructions are all located below 3500 m in the North Atlantic Ocean, in the western part (Keigwin 2004), and might thus capture the young water masses coming from the lower branch of the thermohaline circulation. We only have a longitudinally averaged ocean in CLIMBER-2, which cannot capture such circulation pathways. Moreover, we have seen that in the modern simulation, the deep North Atlantic (below 3500 m) is already too old compared to GLODAP data. The same problem arises for the reconstruction located in the deep North Pacific: by extrapolation we see that the model is too old compared to this data, and this area is already too old in the modern simulation. These results highlight the limits of the CLIMBER-2 model as we clearly need a 3D ocean model to correctly represent circulation in the deep North Atlantic and Pacific. Nonetheless, despite the longitudinally

averaged ocean basins, the CLIMBER-2 model simulates results that are within the LGM $\Delta^{14}\text{C}_{\text{ocn}}$ error bar for 64% of the data points (7 out of 11), which demonstrates some general agreement with the data.

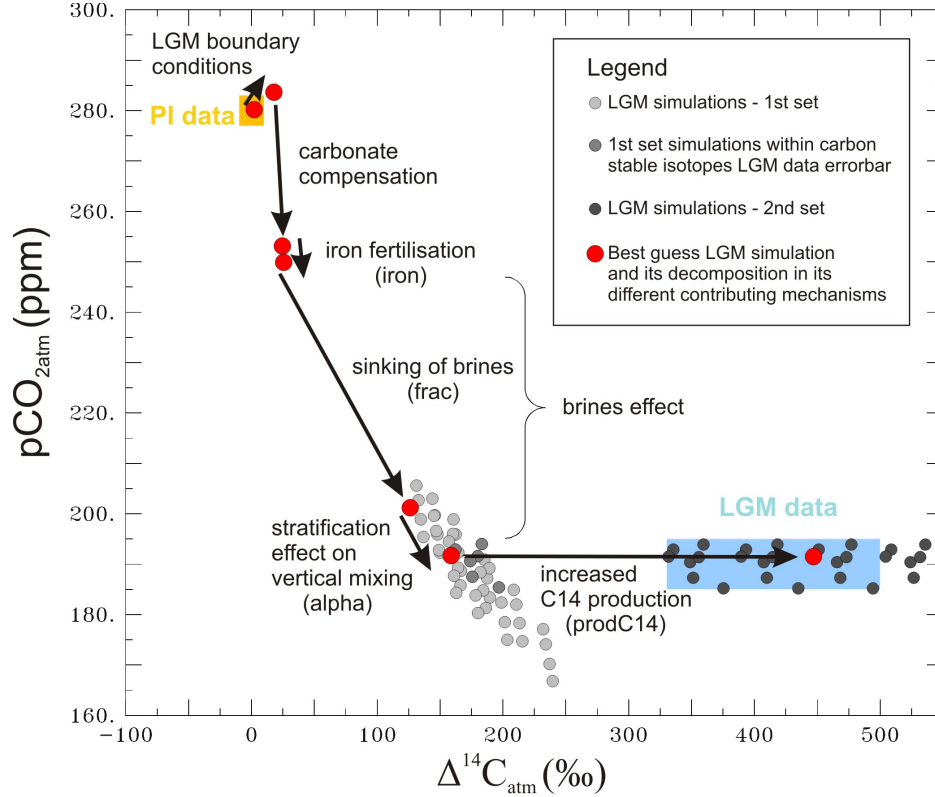


Figure 3 Summary of all the simulations performed and decomposition of the best-guess simulation in the different mechanisms involved. $\text{pCO}_{2\text{atm}}$ is represented as a function of $\Delta^{14}\text{C}_{\text{atm}}$. The different circle colors are explained in the legend box.

We have decomposed the best guess in each of the mechanisms involved in the glacial-interglacial differences to have an estimate of their relative importance (Figure 3). This decomposition is only a first-order estimate, as the different mechanisms presented are non-linear (e.g. enhanced ^{14}C production more strongly affects the atmosphere when the ocean takes up less carbon). As expected from the parameter values, the iron fertilization does not have a significant impact on $\text{pCO}_{2\text{atm}}$ (−3 ppm) nor on $\Delta^{14}\text{C}_{\text{atm}}$ (+1‰). Carbonate compensation only impacts the $\text{pCO}_{2\text{atm}}$ (34% or −30 ppm), not $\Delta^{14}\text{C}_{\text{atm}}$ (2% or +7‰). The brine mechanism (sinking of brines and stratification effect on vertical mixing) has an important impact on both $\text{pCO}_{2\text{atm}}$ (66% or −72 ppm) and $\Delta^{14}\text{C}_{\text{atm}}$ (30% or +133‰ and 85% of the part of $\Delta^{14}\text{C}_{\text{atm}}$ not related to the cosmogenic production, *prodC14*). It is worth noting that in our simulations, the brine mechanism, which implies the existence of an old deep ocean carbon reservoir, is necessary to simulate the $\text{pCO}_{2\text{atm}}$ and $\Delta^{14}\text{C}_{\text{atm}}$ values within the range of the data, so our study supports the existence of such a reservoir.

More importantly, the addition of LGM boundary conditions, carbonate compensation, iron fertilization, sinking of brines, increased stratification, and increased *prodC14* allow us to reach the LGM

data range for pCO_2 , $\delta^{13}\text{C}_{\text{atm}}$, Atlantic $\Delta\delta^{13}\text{C}_{\text{ocn}}$, and $\Delta^{14}\text{C}_{\text{atm}}$, which are the main carbon data constraints existing for that period.

In conclusion, when we take into account carbonate compensation, the sinking of brines mechanism, iron fertilization and stratification-dependent diffusion, not only are the LGM CO_2 and $\delta^{13}\text{C}$ reconciled, but also the $\Delta^{14}\text{C}$. This study also highlights the major role of the brine mechanism in setting the last deglaciation CO_2 level (66%) and $\Delta^{14}\text{C}_{\text{atm}}$ changes (85%, part of $\Delta^{14}\text{C}_{\text{atm}}$ not related to the cosmogenic production). Further simulations need to be done with an ocean general circulation model in order to test the processes involved in a more mechanistic way. Finally, this study is the first attempt to our knowledge of a model experiment to explain the glacial-interglacial differences in $\text{pCO}_{2\text{atm}}$, $\delta^{13}\text{C}$, and $\Delta^{14}\text{C}$ with a coherent LGM climate.

ACKNOWLEDGMENTS

We thank Elisabeth Michel, Claire Waelbroeck, and Fortunat Joos for their helpful discussion on $\Delta^{14}\text{C}$ data and Jean-Claude Dutay and James Orr for their useful explanations on the Ocean Carbon Model Intercomparison Project OCMIP-II database.

REFERENCES

- Adkins J, McIntyre K, Schrag DP. 2002. The salinity, temperature, and $\delta^{18}\text{O}$ of the glacial deep ocean. *Science* 298(5599):1769–73.
- Berger A. 1978. Long-term variations of daily insolation and quaternary climatic changes. *Journal of Atmospheric Sciences* 35:2362–7.
- Bouttes N, Paillard D, Roche DM. 2010. Impact of brine-induced stratification on the glacial carbon cycle. *Climate of the Past* 6:681–710.
- Bouttes N, Paillard D, Roche D, Brovkin V, Bopp L. 2011. Last glacial maximum CO_2 and $\delta^{13}\text{C}$ successfully reconciled. *Geophysical Research Letters* 38: L02705, doi:10.1029/2010GL044499.
- Broecker W, Barker S. 2007. A 190‰ drop in atmosphere's $\Delta^{14}\text{C}$ during the “Mystery Interval” (17.5 to 14.5 kyr). *Earth and Planetary Science Letters* 256(1–2):90–9.
- Broecker W, Clark E. 2010. Search for a glacial-age ^{14}C -depleted ocean reservoir. *Geophysical Research Letters* 37: L13606, doi:10.1029/2010GL043969.
- Brovkin V, Bendtsen J, Claussen M, Ganopolski A, Kubatzki C, Petoukhov V, Andreev A. 2002. Carbon cycle, vegetation, and climate dynamics in the Holocene: experiments with the CLIMBER-2 model. *Global Biogeochemical Cycles* 16(4):1139, doi:10.1029/2001GB001662.
- Brovkin V, Ganopolski A, Archer D, Rahmstorf S. 2007. Lowering of glacial atmospheric CO_2 in response to changes in oceanic circulation and marine biogeochemistry. *Paleoceanography* 22: PA4202, doi:10.1029/2006PA001380.
- Burke A, Robinson L. 2012. The Southern Ocean's role in carbon exchange during the last deglaciation. *Science* 335(6068):557–61.
- Cléroux C, deMenocal P, Guilderson T. 2011. Deglacial radiocarbon history of tropical Atlantic thermocline waters: absence of CO_2 reservoir purging signal. *Quaternary Science Reviews* 30(15–16):1875–82.
- Curry WB, Oppo DW. 2005. Glacial water mass geometry and the distribution of $\delta^{13}\text{C}$ of ΣCO_2 in the western Atlantic Ocean. *Paleoceanography* 20: PA1017, doi:10.1029/2004PA001021.
- De Pol-Holz R, Keigwin L, Southon J, Hebbeln D, Mohtadi M. 2010. No signature of abyssal carbon in intermediate waters off Chile during deglaciation. *Nature Geoscience* 3:192–5.
- Franke J, Paul A, Schulz M. 2008. Modeling variations of marine reservoir ages during the last 45 000 years. *Climate of the Past Discussions* 4:81–110.
- Galbraith E, Jaccard S, Pedersen T, Sigman D, Haug G, Cook M, Southon J, Francois R. 2007. Carbon dioxide release from the North Pacific abyss during the last deglaciation. *Nature* 449(7164):890–3.
- Ganopolski A, Rahmstorf S. 2001. Rapid changes of glacial climate simulated in a coupled climate model. *Nature* 409(6817):153–8.
- Hain MP, Sigman DM, Haug GH. 2011. Short-comings of the isolated abyssal reservoir model for deglacial radiocarbon changes in the mid-depth Indo-Pacific Ocean. *Geophysical Research Letters* 38: L04604, doi:10.1029/2010GL046158.
- Keigwin L. 2004. Radiocarbon and stable isotope constraints on Last Glacial Maximum and Younger Dryas ventilation in the western North Atlantic. *Paleoceanography* 19: PA4012, doi:10.1029/2004PA001029.
- Key RM, Kozyr A, Sabine CL, Lee K, Wanninkhof R, Bullister JL, Feely RA, Millero FJ, Mordy C, Peng T-H. 2004. A global ocean carbon climatology: results from global data analysis project (GLODAP). *Global Biogeochemical Cycles* 18: GB4031.

- Köhler P, Fischer H, Munhoven G, Zeebe R. 2005. Quantitative interpretation of atmospheric carbon records over the last glacial termination. *Global Biogeochemical Cycles* 19: GB4031, doi:10.1029/2004GB002247.
- Köhler P, Muscheler R, Fischer H. 2006. A model-based interpretation of low frequency changes in the carbon cycle during the last 120,000 years and its implications for the reconstruction of atmospheric $\Delta^{14}\text{C}$. *Geochemistry, Geophysics, Geosystems* 7: Q11N06, doi:10.1029/2005GC001228.
- Kwon EY, Hain MP, Sigman DM, Galbraith ED, Sarmiento JL, Toggweiler JR. 2012. North Atlantic ventilation of “southern-sourced” deep water in the glacial ocean. *Paleoceanography* 27: PA2208, doi: 10.1029/2011PA002211.
- Laj C, Kissel C, Mazaud A, Michel E, Muscheler R, Beer J. 2002. Geomagnetic field intensity, North Atlantic Deep Water circulation and atmospheric $\Delta^{14}\text{C}$ during the last 50 kyr. *Earth and Planetary Science Letters* 200(1–2):177–90.
- Marchitto TM, Lehman SJ, Ortiz JD, Flückiger J, van Geen A. 2007. Marine radiocarbon evidence for the mechanism of deglacial atmospheric CO_2 rise. *Science* 316(5830):1456–9.
- Masarik J, Beer J. 1999. Simulation of particle fluxes and cosmogenic nuclide production in the Earth’s atmosphere. *Journal of Geophysical Research* 104(D10): 12,099–11.
- Meissner K, Schmittner A, Weaver A, Adkins J. 2003. Ventilation of the North Atlantic Ocean during the last glacial maximum: a comparison between simulated and observed radiocarbon ages. *Paleoceanography* 18:1023, doi:10.1029/2002PA000762.
- Mix AC, Bard E, Schneider R. 2001. Environmental processes of the ice age: land, oceans, glaciers (EPILOG). *Quaternary Science Reviews* 20(4):627–57.
- Monnin E, Indermühle A, Dällenbach A, Flückiger J, Stauffer B, Stocker TF, Raynaud D, Barnola J-M. 2001. Atmospheric CO_2 concentrations over the last glacial termination. *Science* 291(5501):112–4.
- Muscheler R, Beer J, Wagner G, Laj C, Kissel C, Raisbeck GM, Yiou F, Kubik PW. 2004. Changes in the carbon cycle during the last deglaciation as indicated by the comparison of ^{10}Be and ^{14}C records. *Earth and Planetary Science Letters* 219(3–4):325–40.
- Muscheler R, Beer J, Kubik P, Synal H. 2005. Geomagnetic field intensity during the last 60,000 years based on ^{10}Be and ^{36}Cl from the summit ice cores and ^{14}C . *Quaternary Science Reviews* 24(16–17):1849–60.
- Orr JC. 2004. Modelling of ocean storage of CO_2 - the GOSAC study. IEA Greenhouse Gas R&D Programme Report PH4/37. 96 p. International Energy Agency.
- Peltier W. 2004. Global glacial isostasy and the surface of the ice-age Earth: the ICE-5G (VM2) model and GRACE. *Annual Review of Earth and Planetary Sciences* 32:111–49.
- Petoukhov V, Ganopolski A, Brovkin V, Claussen M, Eliseev A, Kubatzki C, Rahmstorf S. 2000. CLIMBER-2: a climate system model of intermediate complexity. Part I: model description and performance for present climate. *Climate Dynamics* 16(1):1–17.
- Reimer PJ, Baillie MGL, Bard E, Bayliss A, Beck JW, Blackwell PG, Bronk Ramsey C, Buck CE, Burr GS, Edwards RL, Friedrich M, Grootes PM, Guilderson TP, Hajdas I, Heaton T, Hogg AG, Hughen KA, Kaiser KF, Kromer B, McCormac FG, Manning SW, Reimer RW, Richards DA, Southon JR, Talamo S, Turney CSM, van der Plicht J, Weyhenmeyer CE. 2009. IntCal09 and Marine09 radiocarbon age calibration curves, 0–50,000 years cal BP. *Radiocarbon* 51(4): 1111–50.
- Robinson LF, Adkins JF, Keigwin LD, Southon J, Fernandez DP, Wang S-L, Scheirer DS. 2005. Radiocarbon variability in the western North Atlantic during the last deglaciation. *Science* 310(5753):1469–73.
- Rose KA, Sikes EL, Guilderson TP, Shane P, Hill TM, Zahn R, Spero HJ. 2010. Upper-ocean-to-atmosphere radiocarbon offsets imply fast deglacial carbon dioxide release. *Nature* 466(7310):1093–7.
- Sikes E, Samson C, Guilderson T, Howard W. 2000. Old radiocarbon ages in the southwest Pacific Ocean during the last glacial period and deglaciation. *Nature* 405(6786):555–9.
- Skinner LC, Fallon S, Waelbroeck C, Michel E, Barker S. 2010. Ventilation of the deep Southern Ocean and deglacial CO_2 rise. *Science* 328(5982):1147–51.
- Thornalley DJR, Barker S, Broecker WS, Elderfield H, McCave IN. 2011. The deglacial evolution of North Atlantic deep convection. *Science* 331(6014):202–5.
- Tschumi T, Joos F, Gehlen M, Heinze C. 2011. Deep ocean ventilation, carbon isotopes, marine sedimentation and the deglacial CO_2 rise. *Climate of the Past* 7: 771–800.